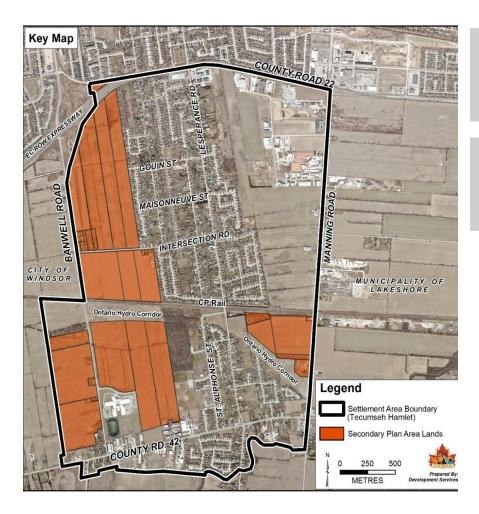
Municipal Class EA & Functional Design





Study Area

The Study Area includes the "Secondary Plan Area Lands" designated for future development in the Tecumseh Hamlet.

Study Purpose

To support the Tecumseh Hamlet Secondary Plan being completed by Dialog Design, Dillon was retained by the Town of Tecumseh to complete a Municipal Class EA and Functional Design for the municipal infrastructure improvements required to service future development in the Secondary Plan Area.

- Proposed infrastructure improvements include transportation, water, wastewater and stormwater management projects.
- The purpose of the Project is to meet the requirements of the Municipal Class EA (2023) and develop a comprehensive Servicing Plan that facilitates the orderly and timely development of the Hamlet.
- Upon completion of this EA, projects identified as recommended will be approved to proceed with construction.



Municipal Class EA & Functional Design



Class EA Process

The Municipal Class Environmental Assessment (MCEA) is an approved planning and design process to ensure that municipal infrastructure projects meet the requirements of the Ontario Environmental Assessment Act.

MCEA PROJECT CATEGORY

The Project was reclassified to a Schedule B project in the recently amended *Municipal Class Environmental Assessment (March 3, 2023)*. Schedule B projects must follow Phases 1 and 2 of the Class EA process and require an "environmental screening". For this project, Phases 1 and 2 were covered by previously completed Master Plans:

- Phase 1, "Problem/Opportunity", provided the need and justification for infrastructure improvements
- Phase 2, "Alternative Solutions", evaluated and identified preferred solutions.

To avoid or minimize adverse impacts, the Schedule B environmental screening process involves:

- The development and evaluation of Design Options to implement the preferred solutions;
- The preparation of an inventory of the potentially affected environment;
- Public and agency consultation;
- The selection of preferred designs; and
- An impact assessment of the preferred designs, including mitigation measures.



Municipal Class EA & Functional Design



Background Studies

Previously Completed Master Plans:

Transportation Projects

- Town of Tecumseh
 Transportation Master Plan (2017)
- City of Windsor Banwell Road Environmental Assessment (2016)
- County Road 42 and 43
 Environmental Assessment (2009)

Water and Wastewater Projects

• Town of Tecumseh Water and Wastewater Master Plan (2019)

Stormwater Projects

- Upper Litter River Watershed Drainage and Stormwater Management (SWM) Master Plan (2023); and
- Tecumseh Drainage Master Plan (2019).

Updated Problem/ Opportunity Statement

The previous Master Plans concluded that road, water, wastewater and SWM projects are needed to service new development in Tecumseh Hamlet. These needs are reinforced by:

- Essex County's recent population, housing, employment and economic growth projections are substantially higher than previous projections
- Steady economic growth is forecasted in Windsor-Essex, associated with the battery manufacturing facility currently under construction; and
- The Province's *More Homes Built Faster Act* sets a target of 30,400 new houses in the County by 2031.







Existing Conditions

Field investigations, to identify any restrictions and constraints to development, will be completed this growing season.

The investigations will include:

- Aquatic Assessments of Pike Creek and Municipal Drains
- Ecological Land Classification (ELC)
- Botanical Surveys





Examples of SCC and SAR include Giant Ironweed (left) and Willowleaf Aster (right), respectively.

Natural Environment Vegetation communities will be also be assessed in the field for their potential to provide habitat for Species at Risk (SAR) and Species of Conservation Concern (SCC).

The following features may provide constraints to development:

- Significant Woodlands (McAuliffe Park);
- Municipal Drains (direct and contributing fish habitat);
- Potential SAR habitat; and
- Candidate Significant Wildlife Habitat (SWH).

Stormwater Management Ponds will include Waterfowl mitigation features to address safety due to proximity to the Windsor International Airport.

DILLON

Municipal Class EA & Functional Design



Existing Conditions

Fisher Archaeological Consulting completed a Stage 1 Archaeological Assessment of the Tecumseh Hamlet Secondary Plan Area lands in 2012:

- Most of these lands have high archaeological potential due to the presence of watercourses, historic Aboriginal, refugee slave and Euro-Canadian settlements and the presence of the Smith Black Cemetery on Banwell Road.
- A Stage 2 Archaeological Assessment is required prior to the construction and the development of infrastructure on lands noted within the Stage 1 archeological report.

Cultural Heritage: Archaeology & Built Heritage The Ministry of Citizenship and Multiculturalism requires the preparation of a Cultural Heritage Evaluation Report (CHER) as part of this project to determine potential impacts on the Study Area's built heritage and cultural landscapes. Important features are:

- The Smith Black Cemetery
- The Banwell Black Settlement of the 1830's, as commemorated by a Provincial plaque
- The Lachance Farm on Intersection Road



Municipal Class EA & Functional Design



Existing Conditions

Socio-Economic Environment Existing Land Uses, Tecumseh Hamlet

- The Hamlet's existing population is about 5,300
- Land uses consist primarily of single detached residences and some commercial uses, community facilities and parks

Provincial Policy Statement (PPS)

- "Settlement Areas" shall be the focus of growth and development
- Full municipal services are the preferred form of servicing
- Municipalities shall consider the wise use and management of natural heritage, water and cultural heritage resources when planning for infrastructure

County of Essex and Town of Tecumseh Official Plans

- Both plans direct all non-agricultural development to "Settlement Areas", including the Tecumseh Hamlet, designated for "Future Development"
- The Town's plan projects a population of 32,050, an increase of 8,750 people by 2045
- Population projections prepared for the County's Official Plan Update project that the Town's population will be between 35,300 and 42,300 by 2051, significantly higher than previous projections
- Full municipal services are required in "Settlement Areas"

Tecumseh Hamlet Secondary Plan

- The Secondary Plan will address the integration of existing and new development, land use distribution, and related infrastructure requirements.
- The plan projects that 1,198 residential units will be built in the Hamlet over the next 10 years, potentially adding 3,000 people



Municipal Class EA & Functional Design



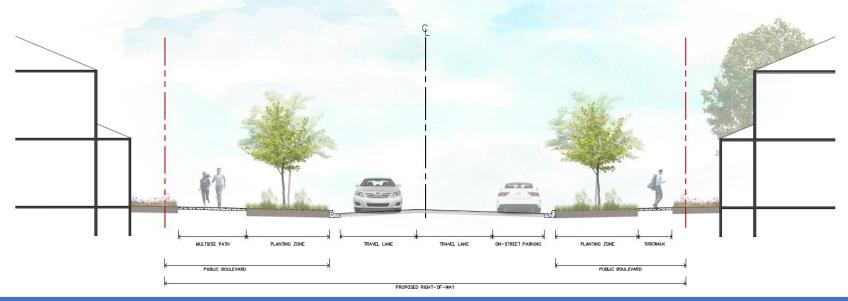
Transportation – Design Options

Town of Tecumseh Transportation Master Plan (2017)

Road improvements were identified as preferred solutions:

- Extension of Urban Collectors to Banwell Road/CR43;
 - Gouin Street:
 - Maisonneuve Street; and
 - Shields Street:
- Intersection Road Reconstruction from a rural cross-section to an urban cross-section.
- New Collector Roadway from Shields Street to CR42 through a new connection

Dillon has developed the following three Design Options for each road improvement project.



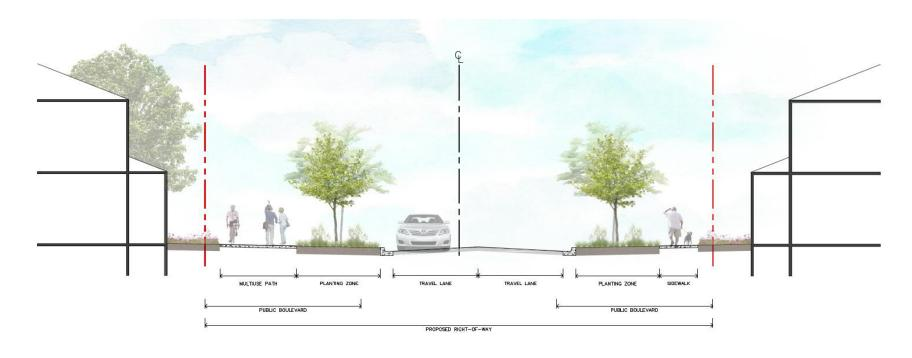
Option 1: Includes Off-Street Cycling Facilities (Multi-Use Path) and On-street Parking



Municipal Class EA & Functional Design



Transportation – Design Options



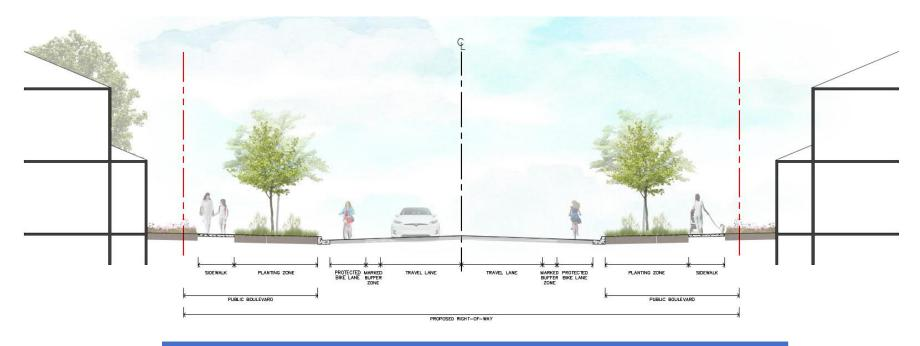
Option 2: Includes Off-Street Cycling Facilities (Multi-Use Path) and No Parking



Tecumseh Hamlet Infrastructure Improvements Municipal Class EA & Functional Design



Transportation – Design Options



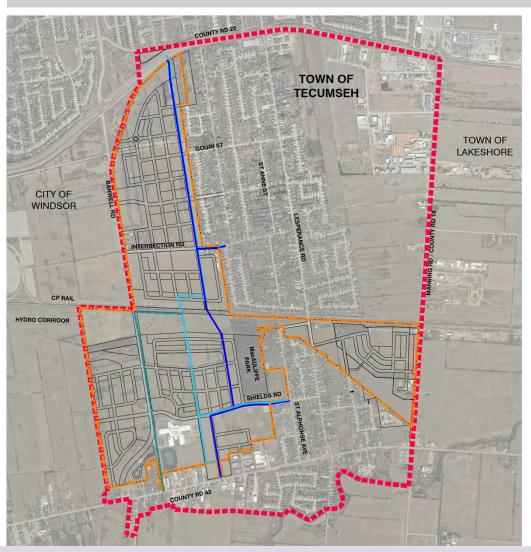
Option 3: Includes On-Street Cycling Facilities and No Parking



Municipal Class EA & Functional Design



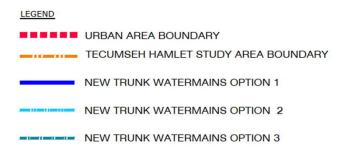
Water – Preferred Solutions and Design Options



Town of Tecumseh Water and Wastewater Master Plan (2019)

The Town's Water and Wastewater Master Plan (WWMP) Update, identified two trunk watermains as preferred water supply solutions:

- West Tecumseh Trunk Watermain, County Road 22 to CP Railway;
- West Tecumseh Trunk Watermain, CP Railway to County Road 42.

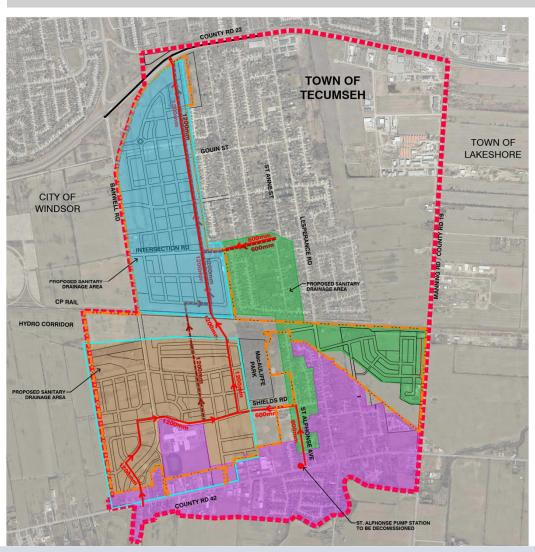




Municipal Class EA & Functional Design



Wastewater – Preferred Solutions and Design Options

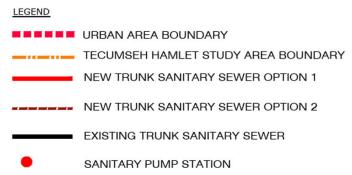


Town of Tecumseh Water and Wastewater Master Plan (2019)

The Town's Water and Wastewater Master Plan (WWMP) identified three sewage projects as preferred solutions for servicing the Hamlet:

- West Tecumseh Trunk Sewer, County Road 22 to CP Railway and Intersection Road Relief Sewer;
- West Tecumseh Trunk Sewer, CP Railway to CR 42; and
- Southeast Hamlet Sanitary Sewer System and Pump Station Outlet.

The west trunk sewer provides opportunity to reassign drainage areas to avoid impacts to existing developed areas (and better distribute sewage flows).

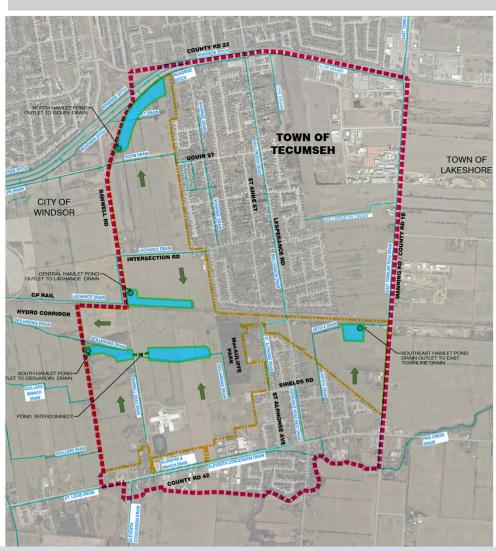




Municipal Class EA & Functional Design



Stormwater - Preferred Solutions & Design Options



Upper Litter River Watershed Drainage and Stormwater Management Master Plan (2023)

The preferred alternative includes grouped stormwater management facilities located within defined stormwater management corridors. The facilities will service multiple properties and can be aligned with development blocks.

Four SWM projects are identified including:

- Four stormwater management ponds;
- Four pump stations; and
- Upstream trunk storm sewer infrastructure.

URBAN AREA BOUNDARY

TECUMSEH HAMLET STUDY AREA BOUNDARY

NEW STORMWATER
MANAGEMENT PONDS

STORM PUMP STATION
STORM SEWER DRAINAGE



Tecumseh Hamlet Infrastructure Improvements Municipal Class EA & Functional Design



Evaluation of Design Options (Next Step)

As the next step in the Class EA process, the Design Options will be compared and evaluated using the following criteria:

Technical Considerations	Cultural Heritage	Natural Environment	Socio-Economic Environment
 Cost Constructability Health and Safety Compatibly with Existing Infrastructure Resiliency to accommodate changes to environment (le. Climate Change) 	 Impacts on Cultural Resources including Archaeological Resources, Built Heritage and Cultural Landscapes 	 Impacts on Aquatic and Terrestrial Resources, Species at Risk (SAR), Potential SAR habitat and Candidate Significant Wildlife Habitat (SWH) 	 Impacts on farmland, residential uses, parks and recreational facilities and all other land uses that are potentially affected by the design options Conformity to Provincial, County and Local land use planning policies.

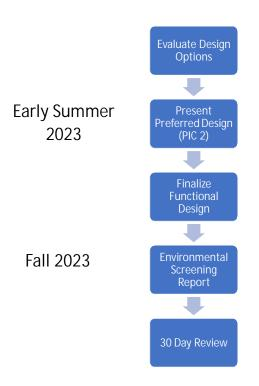
Based on the evaluations, Preferred Design Options will be presented at Public Information Session #2.



Municipal Class EA & Functional Design



Next Steps and Timelines



Provide your input!

To provide comments on this project or request further information, please contact one of the project team members listed below.

Please provide your comments by Thursday May 11, 2023.

Laura Herlehy, P.Eng.
Project Engineer
Dillon Consulting Limited
3200 Deziel Drive Suite 608
Windsor, Ontario, N7M 4V4
Tel: 519-948-4243 ext.3216
Email: lherlehy@dillon.ca

Shane McVitty, P.Eng.
Development Engineer
Town of Tecumseh
917 Lesperance Road
Tecumseh, Ontario, N8N 1W9
Tel: 519-735-2184 ext. 180
Email: smcvitty@tecumseh.ca

Information collected for this study will be used in accordance with the *Municipal Freedom of Information and Protection of Privacy Act*. With the exception of personal information, all comments will become part of the public record.

